

# Caloosa 80 Text and Map Amendment

CPA2022-00017

CPA2022-00018

Privately Initiated Large-Scale Text and Map Amendment

# Caloosa 80 Text and Map Amendment

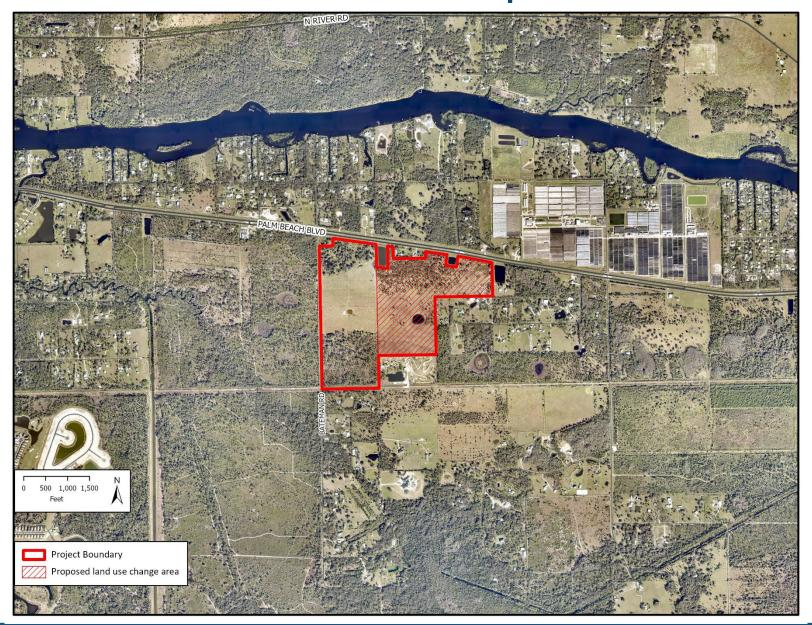
#### Requested Amendments

- Redesignate 92.7 acres from Rural to Sub-Outlying Suburban (Map 1-A)
- Add subject property to Lee County Utilities Future Water and Future Sanitary Sewer Service Area (Maps 4A-4B)
- Amend Table 1(b) to increase residential acreage in the Sub-Outlying Suburban FLU in District 1, Northeast Lee County

#### Summary

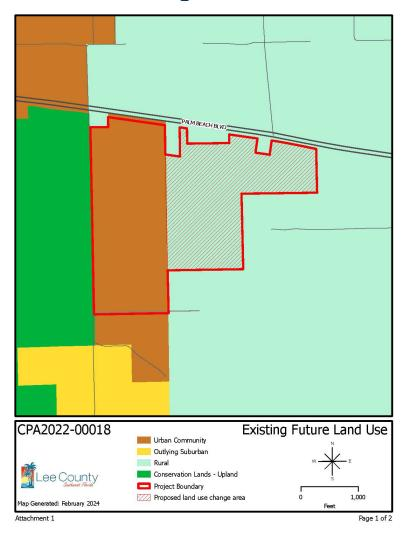
- Allow for 650 transient and non-transient RV sites to be served by Lee County Utilities Water and Sewer services
- Establish sufficient residential acreage in the Sub-Outlying Suburban FLU in District 1, Northeast Lee County, for development of the subject property

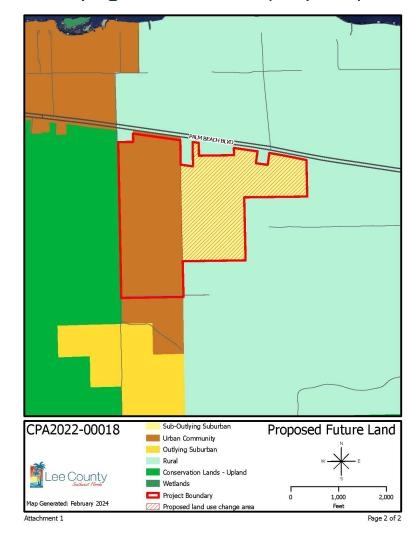
## **Location Map**



#### **FLU Map Amendment**

Redesignate 92.7 acres from Rural to Sub-Outlying Suburban FLU (Map 1-A)





### Lee Plan Analysis

Policy 1.1.11

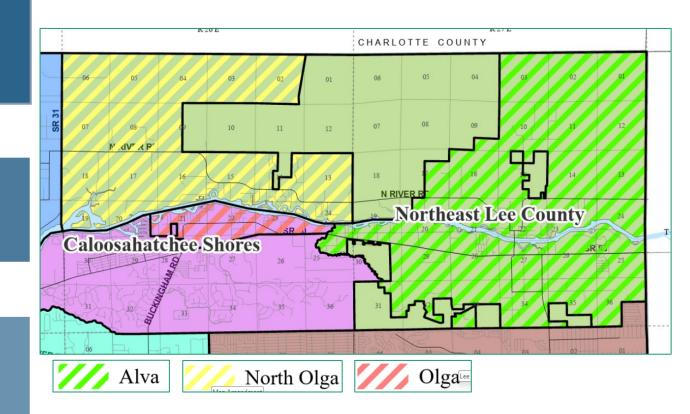
Sub-Outlying Suburban – places where desired to retain low density community character, prohibits industrial; max 2du/ac

Objectives 2.1 and 2.2

Growth Management - adjacent to future urban, Future Water and Sewer Service Area Maps

Policy 17.3.2 and 17.3.3

Public Information Meetings – North Olga and Alva Communities



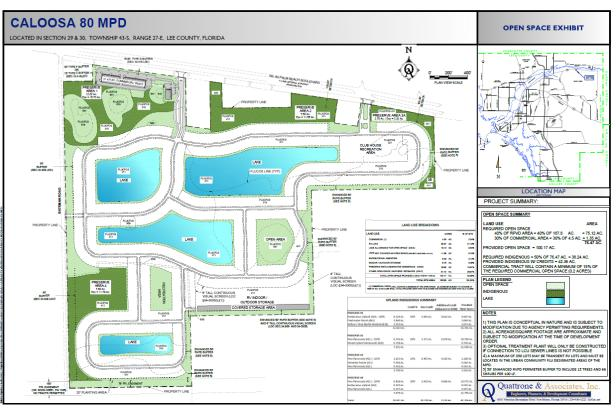
### Lee Plan Analysis

Goal 27 and Goal 28 Northeast Lee County Community Plan Alva Community Plan

Policy 27.1.1 and 27.1.2 Compact development, view of wooded areas, open spaces, protection of environmentally sensitive lands

Policy 28.2.2

FLU amendments that increase the allowable total density must demonstrate consistency with **Goal 28** through a concurrent planned development submittal



DCI2022-00062 – Open Space Exhibit

## Lee Plan Analysis (Policy 28.2.2)

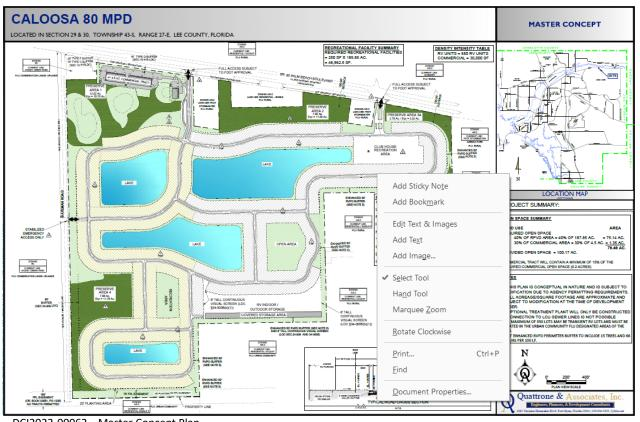
Obj. 28.1 and Policy 28.2.3

Rural Character, sustainable residential development, rural planning practices

**Policy** 28.5.1 Protect natural environment, surface water management system design, natural buffers

Goal 61 and Objective 61.2

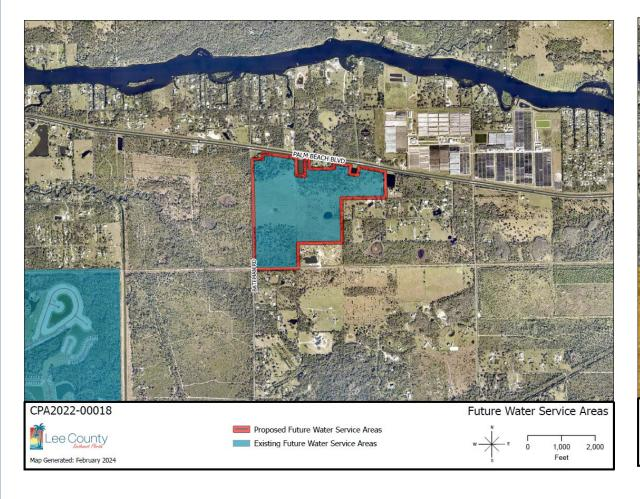
Mimicking the function of natural systems

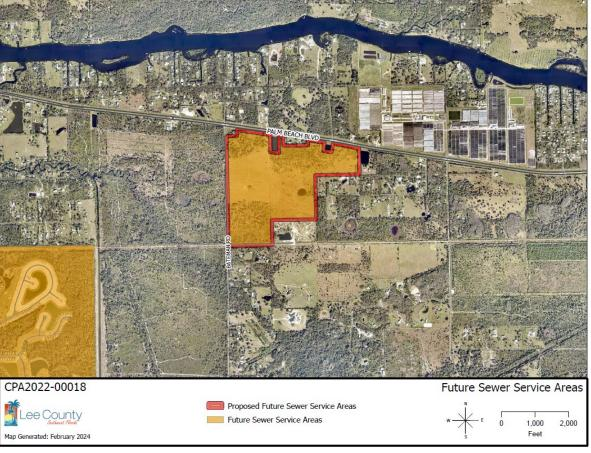


DCI2022-00062 - Master Concept Plan

### Map 4-A, 4-B Amendment

Amend the Lee County Future Utilities Water Service Area Map 4-BA and Future Sanitary Sewer Service Area Map 4-B to include the entire 192.3-acre site





#### Lee Plan Analysis

Standard 4.1.2#4

Providers may contract service areas so another utility may provide service.

Policy 53.1

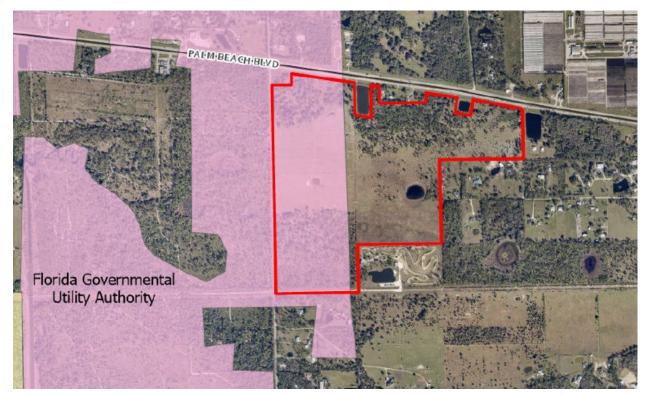
Provide acceptable levels of potable water service throughout the future urban areas

Policy 56.1

Provide sanitary sewer service throughout the future urban areas.

Policy 126.1.4

Development must maintain or improve groundwater levels.



FGUA Wastewater Franchise Area

#### Conclusion and Recommendation

#### Conclusion

- Suitable to retain low-density community character.
- Consistent with the Northeast Lee County and Alva Community Plans.
- Consistent with Policy 28.2.2
- Maintains or improves groundwater levels and Preserves on-site wetlands and indigenous areas.
- Extends water and sewer to lands currently within a future urban area
- Promotes the use of sanitary sewer in a BMAP.
- Amendments to Table 1(b) maintain internal consistency.

#### Recommendation

• Staff recommends *transmittal* of the proposed amendment as provided in Attachment 1.

# Questions

