

#### LEE COUNTY BOARD OF COUNTY COMMISSIONERS

# COMPREHENSIVE PLAN AMENDMENT and ZONING HEARING AGENDA

Wednesday, January 20, 2021

9:30AM

CPA2020-00001 & CPA2020-00002 LEE COUNTY HOMES ASSOCIATES I LLLP

(LEE COUNTY HOMES) - TRANSMITTAL

CPA2020-00003 INSPIRATION AT SOUTH POINTE – ADOPTION

REZ2020-00004

Z-20-034

INSPIRATION AT SOUTH POINTE

DCI2020-00006

Z-20-031

LEHIGH ACRES PARK & RIDE

#### NOTICE OF PROPOSED AMENDMENT TO THE LEE COUNTY COMPREHENSIVE LAND USE PLAN (TRANSMITTAL HEARING)

The Lee County Board of County Commissioners will hold a public hearing to consider proposed amendments to the Lee County Comprehensive Land Use Plan (Lee Plan) on Wednesday, January 20, 2021. The hearing will commence at 9:30 a.m., or as soon thereafter as can be heard, in the Board Chambers, 2120 Main Street in Downtown Fort Myers. At the hearing, the Board will consider the proposed amendments for transmittal to the Florida Department of Economic Opportunity:

CPA2020-00001 & CPA2020-00002 Lee County Homes (Text and Map Amendment): Amend the future land use designation from Sub-Outlying Suburban to Outlying Suburban on 345+ acres located on the east side of Buckingham Road south of Palm Beach Boulevard and amend the Lee Plan Table 1(b) to correspond with the future land use change. The amendments would allow development of up to 1,035 dwelling units.

This transmittal hearing is the first step in a two step public hearing process to amend the Lee Plan. A second hearing will follow the Department of Economic Opportunity's review of the application.

Documentation for the Proposed Comprehensive Plan Amendment is available at <a href="https://www.leegov.com/dcd/planning/cpa">https://www.leegov.com/dcd/planning/cpa</a> or at the Department of Community Development located at 1500 Monroe Street, Fort Myers, Florida. This meeting is open to the public. Interested parties may appear at the meeting and be heard with respect to the proposed plan amendment. A verbatim record of the proceeding will be necessary to appeal a decision made at this hearing.

It is the intent of the Board of County Commissioners that the provisions of this Comprehensive Plan Amendment may be modified as a result of consideration that may arise during Public Hearing(s). Such modifications shall be incorporated into the final version.

Lee County will not discriminate against individuals on the basis of race, color, national origin, sex, age, disability, religion, income or family status. To request language interpretation, document translation or an ADA-qualified reasonable modification at no charge to the requestor, contact Joan LaGuardia, (239) 839-6038, Florida Relay Service 711, at least five business days in advance. El Condado de Lee brindará servicios de traducción sin cargo a personas con el idioma limitado del inglés.

# CPA2020-00001 & CPA2020-00002

# LEE COUNTY HOMES

## Summary Sheet – Transmittal Hearing LEE COUNTY HOMES, CPA2020-00001 & CPA2020-00002

#### Request:

Amend the Future Land Use Map designation from Sub-Outlying Suburban to Outlying Suburban on a 345+/- acre property and amend Lee Plan Table 1(b) to provide additional residential development in the Outlying Suburban Future Land Use category within the Fort Myers Shores planning community.

The subject property is located on the east side of Buckingham Road, about 1¼ miles south of Palm Beach Boulevard (State Road 80).

#### **Summary:**

The requested amendment would increase the maximum standard density of the property from two dwelling units an acre (2 du/acre) to (3 du/acre); this equates to a potential increase of 345 dwelling units on the subject property.

#### **LPA Hearing:**

A motion was made to recommend the BoCC <u>transmit</u> CPA2020-00001 and CPA2020-00002. The motion was called and passed 7-0.

#### VOTE:

RAYMOND BLACKSMITH	AYE
DUSTIN GARDNER	AYE
JAMES INK	AYE
ALI OLIVO	AYE
DON SCHROTENBOER	AYE
STAN STOUDER	AYE
HENRY ZUBA	AYE

#### **Concurrent Planned Development:**

As required by Policy 21.1.3, the applicant filed a concurrent rezoning case. The applicant must demonstrate consistency with the Lee Plan, including the proposed amendments, in order for the companion rezoning to receive a favorable recommendation. The LPA and staff recommend that Lee Plan consistency of the concurrent rezoning be demonstrated prior to the proposed map and text amendments being adopted.

#### **Public Comments:**

No members of the public were present to address the LPA concerning this case. Staff received one comment stating concerns with the adequacy of public facilities and services in the area and increasing density in this location in general.

#### **Recommendation:**

LPA and Staff recommend that the Board of County Commissioners <u>transmit</u> CPA2020-00001 and CPA2020-00002 as provided in Attachment 1 of the staff report.

#### STAFF REPORT FOR CPA2020-00001 and CPA2020-00002:

#### **Lee County Homes**

Privately Initiated Map and Text Amendments to the Lee Plan



#### **Applicant:**

Lee County Homes Associates I LLLP

#### Representative:

Tina M. Ekblad, AICP Morris-Depew Associates, Inc.

#### **Property Location:**

East side of Buckingham Road about 1¼ miles south of SR 80

#### Size:

± 345 acres

#### **Planning Community:**

Fort Myers Shores; Caloosahatchee Shores Community Planning Area

#### **Commissioner District:**

District #5

#### **Attachments:**

Existing Future Land Use Map Proposed Future Land Use Map Table 1(b)

#### **Hearing Dates:**

LPA: 12/07/2020 BoCC: 01/20/2021

#### **REQUEST**

- CPA2020-00002: Amend the Future Land Use Map designation from Sub-Outlying Suburban to Outlying Suburban on 345+/- acres located on the east side of Buckingham Road about 1¼ miles south of SR 80.
- CPA2020-00001: Amend Table 1(b) 2030 Population Allocation to provide additional residential development in the Outlying Suburban Future Land Use category within the Fort Myers Shores planning community.

#### **SUMMARY**

Under the current Future Land Use Map designation, a maximum of 690 dwelling units could be built at two dwelling units per acre. Amending the Future Land Use Map will allow up to 1035 dwelling units on the subject property at three units an acre. This equates to a potential increase of 345 dwelling units on the subject property.

#### **PROJECT LOCATION**

The subject property is located on the east side of Buckingham Road, about 1¼ miles south of Palm Beach Boulevard (State Road 80).

#### FIGURE A: AERIAL LOCATION MAP



#### RECOMMENDATION

Staff recommends that the Board of County Commissioners *transmit* the requested amendments based on the analysis and findings provided in this staff report.

## PART 1 CONCURRENT APPLICATION REVIEW

The applicant has filed a companion rezoning application (DCI2020-00010) that is being reviewed concurrently with this plan amendment application. The applicant is seeking to amend the existing Buckingham 345 RPD to permit a maximum of 1,035 dwelling units.

Florida Statutes Chapter 163.3184(12) provides that "At the request of an applicant, a local government shall consider an application for zoning changes that would be required to properly enact any proposed plan amendment transmitted pursuant to this subsection." This requires Lee County provide concurrent review of the rezoning request.

Staff notes that even with the recommended transmittal of the proposed map and text amendments, the applicant must demonstrate consistency with the Lee Plan, including the proposed amendments, in order for the companion rezoning to receive a favorable recommendation. Staff recommends that consistency with Policy 20.1.6 be demonstrated by the concurrent rezoning, on the MCP and/or as conditions, prior to proposed map and text amendments being adopted.

## PART 2 PROPERTY INFORMATION

#### **Subject Property**

The subject property contains 345+/- acres and is currently known as the Buckingham 345 Residential Planned Development (RPD). The Buckingham 325 RPD (Case #DCI99-10-090.03Z 01.01, Zoning Ordinance Z-00-029) was originally approved for 640 residential units on 325 acres. In 2005, twenty acres were added, the project name changed to Buckingham 345 RPD, and an additional fifty units were approved to the overall RPD (DCI2004-00090, Z-05-074).

The subject property is located on the east side of Buckingham Road, about a 1 ¼ miles south of Palm Beach Boulevard (State Road 80). The subject property is located in the Fort Myers Shores Planning Community and is in the Sub-Outlying Suburban future land use category.

#### **Fort Myers Shores Vision Statement:**

The Fort Myers Shores Planning Community has two components. The subject property is within the Caloosahatchee Shores area located east of I-75. The area is anticipated to grow and currently contains a variety of future land use categories.

Caloosahatchee Shores: This community is located south of the Caloosahatchee River, west of Hickey's Creek, and north of the Orange River; and along I-75 east to the Buckingham Rural Community Preserve, north of SR82 and west to I-75. This community contains three neighborhoods: Fort Myers Shores, Olga, and the Riverdale neighborhood around the intersection of Buckingham Road and SR 80 The Caloosahatchee Shores planning community has a more rural character, but is anticipated to grow substantially over the life of this plan. This area also has a mixture of future land use designations. The majority of land use designations are Suburban, Outlying Suburban, Rural or Urban Community; however, there are some lands designated public facility and industrial interchange.

#### **Current Future Land Use Category - Sub-Outlying Suburban:**

The subject property is designated as Sub-Outlying Suburban on the Future Land Use Map. The Sub-Outlying Suburban future land use category is limited to low density residential development with a maximum of two dwelling units per acre.

**POLICY 1.1.11:** The Sub-Outlying Suburban future land use category is characterized by low density residential areas. Generally the infrastructure needed for higher density development is not planned or in place. This future land use category will be placed in areas where higher densities would be incompatible or where there is a desire to retain a low-density community character. Industrial land uses are not permitted. The standard density range is from one dwelling unit per acre (1 du/acre) to two dwelling units per acre (2 du/acre). Bonus densities are not allowed.

#### **Surrounding Properties**

The surrounding properties are within the Outlying Suburban, Suburban, Urban Community, Rural Community Preserves, Rural, Wetlands, and Public Facilities future land use categories and are zoned Residential Planned Development (RPD), Mixed Use Planned Development (MPD), Residential RS-1 and Agriculture (AG-2). Table 1 provides detailed information on the surrounding properties.

**TABLE 1: SURROUNDING PROPERTIES INFORMATION** 

TABLE 1. SOMMONDING THOSE INTO MINIATION									
	Future Land Use	Zoning	Existing Use						
North	Public Facilities; Outlying Suburban-3 units/acre	AG-2; Portico RPD approved for 1,600 units on 589± acres	Buckingham Exceptional School; Residential (under construction)						
Northeast	Rural -1 unit/acre	River Hall RPD/CPD approved for 2,695 units & 45,000 sf of commercial on 1,978± acres	Residential (under construction)						
South	Rural Community Preserves -1 unit/acre	AG-2	Residential, vacant, & agricultural						
Southeast	Urban Community - 6 units/acre	RS-1	100 foot canal; vacant						
East	Outlying Suburban- 3 units/acre	Portico RPD approved for 1,600 units on 589± acres	Residential (under construction)						
West	Suburban - 6 units/acre	Verandah MPD approved for 1,765 units, 230,000 sf of commercial & 12,000 sf of community facilities on 1,455± acres; OakView RPD approved for 60 units on 16± acres; AG-2	Buckingham Road; Residential & vacant						

## PART 3 STAFF DISCUSSION AND ANALYSIS OF PROPOSED AMENDMENTS

The applicant has proposed to amend the future land use category of the subject property to Outlying Suburban to increase the number of allowable dwelling units. The request includes amending Table 1(b) to accommodate additional population in the Fort Myers Shores Planning Community within the Outlying Suburban future land use category.

The Outlying Suburban future land use designation is described in Policy 1.1.6:

**POLICY 1.1.6**: The Outlying Suburban future land use category is characterized by its peripheral location in relation to established urban areas. In general, this category is rural in nature or contains existing low-density development. Some of the requisite infrastructure needed for higher density development is planned or in place. Industrial land uses are not permitted. The standard density range is from one dwelling unit per acre (1 du/acre) to three dwelling units per acre (3 du/acre). Bonus densities are not allowed. (Ordinance No. 91-19, 03-20, 03-02, 17-13)

The primary difference between the existing Sub-Outlying Suburban future land use designation of the property and the proposed Outlying Suburban designation is the permissible residential density. Under the current designation, a maximum of 690 dwelling units could be built. Amending the future land use map will allow up to 1,035 dwelling units on the subject property. This equates to an increase of 345 dwelling units on the subject property. The allowable commercial uses and the prohibition of industrial uses are the same under both categories and, therefore, will not change by the proposed amendments.

The subject property is surrounded by property designated as Outlying Suburban, Suburban, Urban Community, Rural Community Preserve, Rural, Wetlands, and Public Facilities on the Future Land Use Map. As provided in Lee Plan Table 1(a), the surrounding densities range from a maximum of one unit per twenty acres (Wetlands) to a maximum standard density of six units an acre (Urban Community and Suburban). The proposed amendment will allow development of the property within the range of densities currently allowed on surrounding properties.

#### **Lee Plan Consistency**

The proposed amendment is consistent with Lee Plan Goal 2: Growth Management; the proposed amendment would support development with an increased density of one unit an acre in an area where infrastructure and services are available (see discussion below in Service Availability). The Lee Plan provides that in the Sub-Outlying Suburban future land use category "the infrastructure needed for higher density development is not planned or in place," whereas in the Outlying Suburban future land use category "some of the requisite infrastructure needed for higher density development is planned or in place."

The request is also consistent with Policy 5.1.5 which is to "protect residential areas from any encroachment of uses that would be destructive to the character and integrity of the area." The proposed residential use in an existing residential area is not an encroachment of use. The applicant will be required to demonstrate through the concurrent planned development that the proposed density is compatible with, and not destructive to, the surrounding land uses.

Consistent with Policies 17.3.2, 17.3.3 and 17.3.4, the applicant conducted a public information meeting within the Caloosahatchee Shores Community Plan area on July 6, 2020. The attendees asked about

density and zoning related questions. The applicant also conducted a public information meeting within the Buckingham Community Planning area on July 7, 2020. The attendees asked primarily zoning related questions.

The proposed Outlying Suburban future land use designation would increase the density allowed adjacent to the Rural Community Preserve which requires consideration of Policy 20.1.6 of the Buckingham Community Plan Goal as provided below.

**POLICY 20.1.6:** When possible, residential development adjacent to the Rural Community Preserve future land use category should make appropriate transitions to the Community Plan area with a graduated increase in density as development moves away from the Rural Community Preserve future land use category boundary. Appropriate buffers will be established for projects adjacent to the Rural Community Preserve future land use category boundary during the rezoning process.

The requested three units an acre is the same allowable density on the property immediately north of the subject property and will continue to provide an appropriate transition between the Rural Community Preserves future land use category density of one unit an acre, located south of the property, and lands to the north, near the intersection of Palm Beach Boulevard, located within the Suburban future land use category with a maximum density of six units an acre. In addition, the applicants have committed, through the concurrent rezoning, to transition the lot size within the development, locating larger lots closer to the property's southern boundary (adjacent to property within the Rural Community Preserves future land use category)

Policy 20.1.6 also provides that "appropriate buffers be established for projects adjacent to the Rural Community Preserve future land use category during the rezoning process." This will be reviewed for consistency as part of the concurrent rezoning.

The request is consistent with Goal 21, the Caloosahatchee Shores Community Plan. Goal 21, in part, is to protect the existing character, natural resources and quality of life in Caloosahatchee Shores Community Plan area, while promoting new development, redevelopment and maintaining a more rural identity for the neighborhoods east of I-75. The Lee Plan provides that "In general, this category [Outlying Suburban] is rural in nature or contains existing low-density development." The Outlying Suburban future land use category is consistent with Lee Plan's goal of maintaining a more rural identity while promoting new development in Caloosahatchee Shores.

The request is also consistent with Policy 21.1.3 which requires that amendments to the Future Land Use Map that increase density or intensity be accompanied with a concurrent planned development rezoning. As previously stated the concurrent planned development rezoning is DCI2020-00010.

#### Table 1(b)

The request to amend Table 1(b) is consistent with Goal 5 to provide sufficient land in appropriate locations on the Future Land Use Map to accommodate the 2030 projected population of Lee County. To maintain the 2030 Lee County adopted population accommodations, Table 1(b) is being amended to increase the residential acres in the Outlying Suburban future land use category and to decrease the residential acres in the Sub-Outlying Suburban future land use category within the Fort Myers Shore planning community. In order to make the population balance countywide, additional changes are also proposed as shown on the proposed Table 1 (b) located in Attachment 1.

#### **Transportation:**

Access to the property is from Buckingham Road which is a paved, county-maintained, two-lane arterial roadway that intersects with Palm Beach Boulevard/SR 80 to the north. SR 80 is a state-maintained, four-lane median divided arterial roadway that accesses I-75. I-75 is a six-lane median divided freeway maintained by the State. Buckingham Road also links to Cemetery Road and Orange River Boulevard. Both are paved two lane collector roadways maintained by the county. SR 31 is located off of SR 80. SR 31 is an arterial roadway maintained by FDOT.

The 5 year analysis indicates that Buckingham Road from SR 80 to Orange River Blvd is projected to operate at LOS "F" with and without the project in Year 2025. SR 80 from Buckingham Road to SR 31 is projected to operate at LOS "D" without the project and LOS "E" with the project which is below the State adopted LOS standard for the Year 2025.

The Long Range 2040 Horizon LOS analysis indicates that Buckingham Road from Gunnery Road to SR 80, Orange River Blvd from SR 80 to Buckingham Road, SR 80 from Buckingham Road to SR 31, and SR 31 from SR 80 to SR 78 are projected to operate at LOS "F" with and without the project in Year 2040.

Transportation concurrency is not required per Florida Statutes Section 163.3180.

#### **Service Availability**

Consistent with Objective 2.2, there are adequate potable water, sanitary sewers, solid waste, police, fire/EMS, schools and mass transit services to accommodate the proposed amendment.

Mass Transit: The closest bus route is Route 100 along Palm Beach Boulevard located approximately 1 ½ miles north of the subject property. The property is not within ¼ mile of a fixed route corridor.

**Utilities:** The subject property has access to water and sewer services. It is within the Lee County Utilities future services area. Potable water is available from the Olga Water Treatment Plant. Wastewater service will be provided by the City of Fort Myers North Water Reclamation Facilities.

**Solid Waste**: The subject property has access to solid waste services. Solid waste collection services will be provided by Lee County using the Lee County Resource Recovery Facility and the Lee-Hendry Regional Landfill.

Fire: The Fort Myers Shores Fire Protection indicated they are capable of providing fire protection.

**EMS:** The subject property has access to EMS services. In a letter dated January 16, 2020, Lee County Emergency Medical Services indicates they will be able to serve the property from Medic 11 located 5.6 miles west of the property, and a second EMS facility located 8 miles from the property.

**Police:** The Lee County Sheriff will provide law enforcement services primarily from the Central District office in Fort Myers. The Sheriff indicated in a letter dated January 7, 2020 that the development of the subject property will not affect the ability of the Lee County Sheriff's Office to provide core services at this time.

**Schools:** There is adequate school seat capacity to serve the subject property and the project's generation of elementary, middle and high school students.

## PART 4 CONCLUSIONS

The Outlying Suburban future land use category on the subject property will allow residential densities comparable with those allowed in the surrounding area and will maintain the standards for commercial and industrial uses since they are the same in both the Sub-Outlying Suburban and Outlying Suburban future land use categories. The area will remain designated as a future suburban area without increasing the allowable commercial and industrial intensities.

Density, design and mitigation are guided by Lee Plan policies that will be enforced through the planned development rezoning. Prior to adoption of the proposed map and text amendments, staff recommends that consistency with Policy 20.1.6 be demonstrated in the concurrent rezoning.

The amendments to change the Future Land Use Map designation of the subject property to Outlying Suburban and to Table 1(b) for population accommodation are consistent with the Lee Plan.

For the reasons discussed in this staff report, Staff recommends that the Board of County Commissioners *transmit* the proposed amendments.

# PART 5 LOCAL PLANNING AGENCY REVIEW AND RECOMMENDATION

DATE OF PUBLIC HEARING: December 7, 2020

#### A. LOCAL PLANNING AGENCY REVIEW:

The Applicant presented a detailed presentation of the proposed map and text amendments. The presentation addressed background/history of property entitlements, surrounding properties, availability of public services, the concurrent rezoning request, community meetings, transportation, and consistency with the Lee Plan.

Staff provided a brief presentation for the amendment which covered consistency with the Lee Plan and staff recommendation. No members of the public were present to address the LPA concerning this case.

Members of the LPA asked questions about the Level of Service on Buckingham Road and the concurrent planned development rezoning.

The LPA also discussed that, even with the recommended transmittal of the proposed amendments, the applicant must demonstrate consistency with the Lee Plan, including the proposed amendments, in order for the companion rezoning to receive a favorable recommendation. They also agreed with staff's recommendation that consistency with Policy 20.1.6 be demonstrated by the concurrent rezoning, on the MCP and/or as conditions, prior to proposed map and text amendments being adopted.

#### **B. LOCAL PLANNING AGENCY RECOMMENDATION:**

A motion was made to find the map and text amendments consistent with the Lee Plan and to recommend that the Board of County Commissioners <u>transmit</u> CPA2020-00001 and CPA2020-00002. The motion passed 7 to 0.

#### VOTE:

RAYMOND BLACKSMITH	AYE
DUSTIN GARDNER	AYE
JAMES INK	AYE
ALI OLIVO	AYE
DON SCHROTENBOER	AYE
STAN STOUDER	AYE
HENRY ZUBA	AYE

## PART 6 ATTACHMENTS

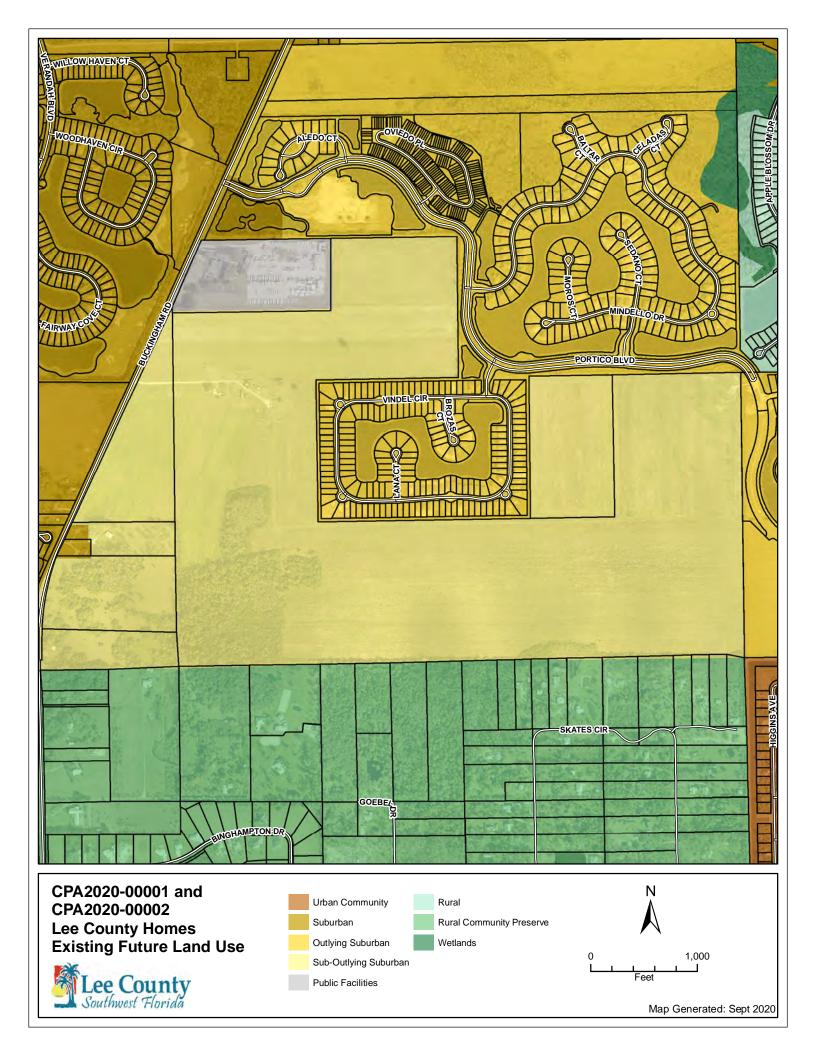
#### **Attachments:**

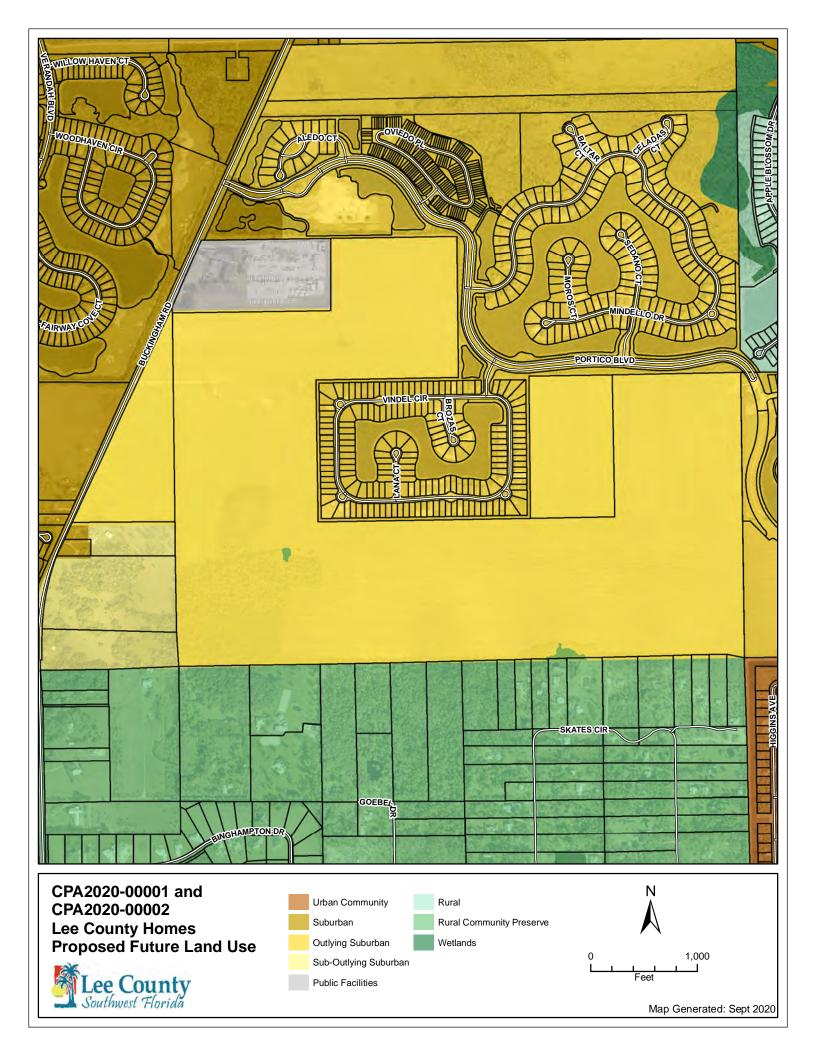
- Attachment 1:
  - o Proposed Future Land Use Map
  - o Proposed Table 1(b)
- Existing Future Land Use Map
- Agency and Staff Comments

#### **Electronic Files:**

https://www.leegov.com/dcd/planning/cpa/compplansearch?case=CPA2020-00001 and https://www.leegov.com/dcd/planning/cpa/compplansearch?case=CPA2020-00002

# ATTACHMENT 1





	Future Land Use Category	Lee County Totals	Northeast Lee County	Boca Grande	Bonita Springs	Fort Myers Shores	Burnt Store	Cape Coral	Captiva	Fort Myers	Fort Myers Beach	Gateway/ Airport	Daniels Parkway
	Intensive Development	1,361	-			5		27		250			
- 1	Central Urban	14,766				225				230			IL I
	Urban Community	17,021 16,902	520	485		637				- 1		250	
	Suburban	16,623				1,810				85			
	Outlying Suburban	3,843- 4,031	30			40 228	20	2	500				1,438
	Sub-Outlying Suburban	1,955 1,762	1			547 354						227	
	Commercial									100			
ry	Industrial	79						7		39		20	
180	Public Facilities	1							1				
Category	University Community	850										$z = t_1$	
2	Destination Resort Mixed Use Water Dependent	8		7		18 1							
nse	Burnt Store Marina Village	4		b 11			4		4				
q	Industrial Interchange												
Future Land	General Interchange	151								5		11	58
e L	General Commercial Interchange	1		117.10									
m	Industrial Commercial Interchange	1 1		21.22		7							
n	University Village Interchange							2					
	Mixed Use Interchange					0						The State of	
B	New Community	2,100	1,200									900	
Residential By	Airport												
ma	Tradeport	9		1100		0						9	
id	Rural	8,313	1,948			1,400	636	3					1,500
ses	Rural Community Preserve	3,100	-										
	Coastal Rural	1,300				1							0
	Outer Island	202	5			1			150				3
=	. Open Lands	2,805	250				590						120
-	Density Reduction/ Groundwater Resource	6,905	711									94	2
- 1	Conservation Lands Upland			Diam'r									-
3	Wetlands												D
	Conservation Lands Wetland									-		D 20 E1	- 101
Un	incorporated County Total Residential	81,396 81,727	4,664	485		4,665 4660	1,250	29	651	604		1,511	3,116
Co	mmercial	12,793	177	52		400	50	17	125	150		1,100	440
	dustrial	13,801	26	3		400	5	26		300		3,100	10
Von	Regulatory Allocations								1-633				iii
Pu	blic	82,565 82,570	7,100	421		2,000 2005	7,000	20	1,961	350		7,752	2,477
Ac	tive AG	17,027	5,100			550	150	E E					20
Pas	ssive AG	43,786	12,229			2,500	109					1,241	20
Co	nservation	81,933	2,214	611		1,142	3,236	133	1,603	748		2,947	1,733
Va	cant	23,874 23,993	1,953			61	931	34		45		300	151



Total	357,176	33,463	1,572	11,718	12,731	259	4,340	2,197	17,951	7,967
Population Distribution (unincorporated Lee County)	495,000	9,266	1,531	 30,861	3,270	225	530	5,744	 18,333	16,375

Fu	uture Land Use Category	Iona/ McGregor	San Carlos	Sanibel	South Fort Myers	Pine Island	Lehigh Acres	Southeast Lee County	North Fort Myers	Buckingham	Estero	Bayshore
	Intensive Development				660	3	42		365		9	
	Central Urban	375	17		3,140		8,179		2,600			
	Urban Community	850	1,000		860	500	<del>11,359</del> 11,240			110	450	
	Suburban	2,488	1,975		1,200	675			6,690		1,700	
	Outlying Suburban	377				600			382		454	
	Sub-Outlying Suburban		25						140	66		950
	Commercial											
<u> </u>	Industrial	5	5		10							
Future Land Use Category	Public Facilities											
#	University Community		850									
O.	Destination Resort Mixed Use Water Dependent	8						· · · · · · · · · · · · · · · · · · ·				
<i>§</i> [−	Burnt Store Marina Village										***************************************	
ヹヿ	Industrial Interchange											
え	General Interchange							15	31		6	30
7  -	General Commercial Interchange											
2  -	Industrial Commercial Interchange											
五一	University Village Interchange											
╚┝	Mixed Use Interchange				<del> </del>							
E	New Community											
<u> </u>	Airport						-					
Residential By		-	<del> </del>		<del>                                     </del>							
de:	Tradeport  Rural		90		-	190	14		500	50	635	1,350
182 <u> </u>			70		+	170	14		300	3,100	633	1,330
≈ ⊢	Rural Community Preserve				<del> </del>	1 200				3,100		
	Coastal Rural	<del></del>			<del> </del>	1,300						
_	Outer Island	11				45			45			1.000
-	Open Lands								45			1,800
-	Density Reduction/ Groundwater Resource							4,000				2,100
<u> </u>	Conservation Lands Upland											<b></b>
⊢	Wetlands											<u> </u>
L	Conservation Lands Wetland		2012				10.50					1.500
	corporated County Total Residential	4,104	3,962		5,870	3,313	19,594 19,475	4,015	10,753	3,326	3,254	6,230
	nercial	1,100	1,944		2,100	226	1,300	68	1,687	18	1,700	139
Indus		320	450		900	64	300	7,246	554	5	87	5
Von R	Regulatory Allocations						4 1000					
Public	С	3,550	3,059		3,500	2,100	15,289	12,000	4,000	1,486	7,000	1,500
Active	e AG					2,400		7,171	200	411	125	900
Passiv	ve AG					815		17,521	1,532	3,619	200	4,000
Conse	ervation	9,306	2,969		188	14,767	1,541	31,210	1,317	336	5,068	864
Vacar	nt	975	594		309	3,781	<del>9,880</del> 9,999	470	2,060	1,000	800	530
Total		19,355	12,978		12,867	27,466	47,904	79,701	22,103	10,201	18,234	14,168
Popul	lation Distribution (unincorporated Lee County)	34,538	36,963		58,363	13,265	153,011	1,270	71,001	6,117	25,577	8,760

# AGENCY/STAFF COMMENTS

CPA2020-00001 & CPA2020-00002

LEE COUNTY HOMES



This record search is for informational purposes only and does NOT constitute a project review. This search only identifies resources recorded at the Florida Master Site File and does NOT provide project approval from the Division of Historical Resources. Contact the Compliance and Review Section of the Division of Historical

Resources at 850-245-6333 for project review information.

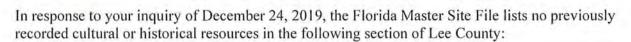
December 26, 2019

Heather M. Urwiller

Morris Depew 2914 Cleveland Avenue Fort Myers, FL 33901

Phone: 239.337.3993

Email: HUrwiller@M-DA.com



Property directly south of 3291 Buckingham Road, Fort Myers, as depicted in the aerial imagery provided by the client.

When interpreting the results of this search, please consider the following information:

- This search area may contain unrecorded archaeological sites, historical structures or other resources even if previously surveyed for cultural resources.
- Federal, state and local laws require formal environmental review for most projects. This search DOES NOT constitute such a review. If your project falls under these laws, you should contact the Compliance and Review Section of the Division of Historical Resources at 850-245-6333.

Please do not hesitate to contact us if you have any questions regarding the results of this search.

Sincerely,

Joseph A. Bomberger

Archaeological Data Analyst

Florida Master Site File

Joseph.Bomberger@DOS.MyFlorida.com

CPA 2020-00002

**■**Florida

COMMUNITY DEVELOPMENT

#### **GL Homes Aerial Exhibit**



Subject Property



3401 Metro Parkway Fort Myers, FL 33901 Phone: (239) 533-0393

John E. Manning District One

January 7, 2020

Cecil L. Pendergrass District Two

Ray Sandelli District Three

Brian Hamman District Four

Frank Mann District Five

Roger Desjarlais County Manager

Richard Wesch County Attorney

Donna Marie Collins County Hearing Examiner January 7, 2020

Heather M. Urwiller Morris Depew, Inc 2914 Cleveland Ave Fort Myers, FL 33901

RE: GL Homes (f.k.a Buckingham 345)

Dear Ms. Urwiller,

LeeTran has reviewed the request for service availability regarding GL Homes (f.k.a Buckingham 345), located southeast of Buckingham Road. After reviewing the site and comparing the location with our existing and planned route locations according to the 2016 Transit Development Plan (TDP), the following has been determined:

- Currently, the closest route to the identified site is the Route 100 along Palm Beach Boulevard
- The identified site does not lie within the one-quarter mile of a fixed-route corridor via safe pedestrian access.
- The 2016 TDP does not identify the need for enhanced or additional transit services in the area.

Conclusion: Developer will not be required to connect to or improve transit facilities because pedestrian access from proposed development to closest stop is greater than one-quarter mile.

If transit services have been extended within one-quarter mile of the proposed development at time of a DO submittal, necessary improvements will be determined at that time.

If you have any questions or require further information, please do not hesitate to contact me at (239) 533-0340 or <a href="mailto:JPuente@leegov.com">JPuente@leegov.com</a>.

Sincerely,

Jorge J. Puente

CPA 2020-00002

Jorge J. Puente

Service Planner, LeeTran Mobility Enhancement Team

RECEIVED



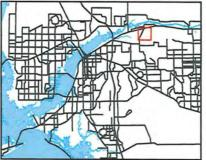
### **Development Review**

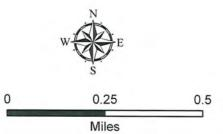
Proposed Residential Development GL Homes (f.k.a Buckingham 345)

Bus Stops

Bus Routes

Development Review







Prepared by LeeTran Planning Department

# FORT MYERS SHORES FIRE PROTECTION & RESCUE SERVICE DISTRICT 12345 PALM BEACH BOULEVARD S.E. FORT MYERS, FL. 33905 (239) 694-2833 Fax (239) 694-3355

January 3, 2020

Heather M. Urwiller, AICP, CFM Principle Planner 2914 Cleveland Avenue Fort Myers, FL 33901

RE: Request for Letter of Availability

Dear Ms. Urwiller:

Thank you for taking my phone call this morning. We discussed the Buckingham 345 property your client is interested in developing and your request for a Letter of Availability as it pertained to fire service response.

The Public Protection Classification for our fire district is Class 3/10. The GL Homes (Buckingham 345) property should fall within Class 3 designation for fire insurance purposes since the property is within 5-miles of the fire station. Please remember that the other consideration is that all residences must be within 1000 feet of a fire hydrant. Unless there is a dramatic street configuration that would cause extended driving distance the property driving distance from our fire station should be 5-miles or less.

Respectfully submitted for your review,

Chris Dowaliby EFQ, BS, BSN

Fire Chief



John E. Manning District One

January 9, 2020

Cecil L Pendergrass

District Two

District Three Brian Hamman District Four

Ray Sandelli

Frank Mann District Five

Roger Designais County Manager

Richard Wm. Wesch County Attorney

Donna Marie Collins Hearing Examiner

Ms. Heather Urwiller Principal Planner Morris Depew Associates, Inc. 2914 Cleveland Ave., Fort Myers, FL 33901

SUBJECT: GL Homes (f.k.a Buckingham 345) - Letter of Availability

Dear Ms. Urwiller:

The Lee County Solid Waste Division is capable of providing solid waste collection service for the approximate 995 single family units proposed for the project knows as GL Homes/Buckingham 345 Development located in the Buckingham area of East Fort Myers through our franchised hauling contractors. Disposal of the solid waste from this development will be accomplished at the Lee County Resource Recovery Facility and the Lee-Hendry Regional Landfill. Plans have been made, allowing for growth, to maintain long-term disposal capacity at these facilities.

Solid Waste Ordinance (11-27) defines those residential dwelling units that are eligible to receive curbside residential collection service and requirements for those as multi-family and/or commercial dwellings. It further establishes that Property Owners will be responsible for all future applicable solid waste assessments and fees.

If you have any questions, please call me at (239) 533-8000.

Sincerely,

Brigitte Kantor

**Brigitte Kantor Public Utilities Manager** Solid Waste Division

# Carmine Marceno Sheriff



### State of Florida County of Lee

January 7, 2020

Heather M. Urwiller Morris-Depew Associates 2914 Cleveland Ave. Fort Myers, FL 33901

Ms. Urwiller,

The Lee County Sheriff's Office has reviewed your Letter of Availability request for an existing +-345 acre subdivision known as Buckingham 345, a Residential Planned Development that is approved for the development of 690 single-family dwelling units.

The proposed Comprehensive Plan Amendment and Planned Development to permit an additional 305 units for a total of 995 single-family units would not affect the ability of the Lee County Sheriff's Office to provide core levels of service at this time.

Law enforcement services will be provided from our Central District offices in Fort Myers. As this development builds out, we will factor its impact into our annual manpower review and make adjustments accordingly. At the time of application for a Development Order or building permit, we request that the applicant provide a Crime Prevention Through Environmental Design (CPTED) report done by the applicant and given to the Lee County Sheriff's Office for review and comment.

Please contact Community Response Unit Manager Beth Schell at (239) 477-1676 with any questions regarding the CPTED study.

Respectfully

Rich Snydor

Major, Patrol Bureau





John E. Manning District One

Cecil L Pendergrass District Two

Ray Sandelli District Three

Brian Hamman District Four

Frank Mann District Five

Roger Desjarlais County Manager

Richard Wm. Wesch County Attorney

Donna Marie Collins Hearing Examiner January 16, 2020

Heather Urwiller Morris Depew 2914 Cleveland Ave. Fort Myers, FL 33901

Re: Letter of Service Availability - Buckingham 345

Ms. Urwiller,

I am in receipt of your letter requesting a Letter of Service Availability for the development of Buckingham 345, located near Fort Myers Shores.

Lee County Emergency Medical Services is the primary EMS transport agency responsible for coverage at the address you have provided. Because we currently serve this area and have a sufficient response data sample, we evaluated response times in this vicinity to simulate the anticipated demand and response.

The primary ambulance for this location is Medic 11, located 5.6 miles west; there is a second EMS station within eight miles of the proposed location. These locations are projected to be able to meet existing service standards, as required in County Ordinance 08-16, and no additional impacts are anticipated at this time.

It is our opinion that the service availability for the proposed development of this property is adequate at this time. Should the plans change, especially the density, a new analysis of this impact would be required.

Sincerely,

Benjamin Abes

Chief

Division of Emergency Medical Services



John E. Manning District One

Cecil L Pendergrass District Two

Raymond Sandelli District Three

Brian Hamman District Four

Frank Mann District Five

Roger Desjarlais County Manager

Richard Wm Wesch County Attorney

Donna Marie Collins County Chief Hearing Examiner January 23, 2020

Via E-Mail

Heather M Urwiller, AICP, CFM Morris Depew Associates, Inc. 2914 Cleveland Avenue Fort Myers, FL 33901

RE: Potable Water and Wastewater Availability

GL Homes, +/- 345-Acre Parcel for Residential Development STRAP # 32-43-26-00-00003.0000 and 33-43-26-00-00004.0000

Dear Ms. Urwiller:

The subject property is located within Lee County Utilities Future Service Area as depicted on Maps 6 and 7 of the Lee County Comprehensive Land Use Plan. Potable water and sanitary sewer lines are in operation adjacent to the property mentioned above. However, in order to provide service to the subject parcels, developer funded system enhancements such as line extensions may be required.

Your firm has indicated that this project will consist of 1035 single family residential units with an estimated flow demand of approximately 258,750 gallons per day. Lee County Utilities presently has sufficient capacity to provide potable water and sanitary sewer service as estimated above.

Availability of potable water and sanitary sewer service is contingent upon final acceptance of the infrastructure to be constructed by the developer. Upon completion and final acceptance of this project, potable water service will be provided through our Olga Water Treatment Plant.

Sanitary sewer service will be provided by our the City of Fort Myers North Water Reclamation Facility. The Lee County Utilities' Design Manual requires the project engineer to perform hydraulic computations to determine what impact this project will have on our existing system.

Prior to beginning design work on this project, please meet with LCU Staff to determine the best point of connection and discuss requirements for construction.

This letter should not be construed as a commitment to serve, but only as to the availability of service. Lee County Utilities will commit to serve only upon receipt of all appropriate connection fees, a signed request for service and/or an executed service agreement, and the approval of all State and local regulatory agencies.

GL Homes - Letter.Docx January 23, 2020 Page 2

Further, this letter of availability of potable water and sanitary sewer service is to be utilized for Comprehensive Plan Amendment only. Individual letters of availability will be required for the purpose of obtaining building permits.

Sincerely,

LEE COUNTY UTILITIES

Mary McCormic Technician Senior

239-533-8532

UTILITIES ENGINEERING



#### THE SCHOOL DISTRICT OF LEE COUNTY

#### **Cindy Leal Brizuela**

Senior Planner 2855 Colonial Boulevard, Fort Myers, FL 33966 | **0:** 239.335.1432

June 12, 2020

Sharon Jenkins-Owen, AICP
Principal Planner
Planning Section – Department of Community Development
1500 Monroe Street
Fort Myers, FL 33901

RE: CPA2020-00001/CPA2020-00002

Dear Ms. Jenkins-Owen:

This letter is in response to your request for concurrency review dated May 29, 2020 for the subject property located of CPA2020-00002 in regard to educational impact. The project is located in the East Choice Zone, E2.

This development is a request for up to 1035 single-family housing units. With regard to the interlocal agreement for school concurrency the generation rates are created from the type of dwelling unit and further broken down by grade level.

For single-family homes, the generation rate is .297 and further broken down by grade level into the following, .149 for elementary, .071 for middle and .077 for high. A total of 307 school-aged children would be generated and utilized for the purpose of determining sufficient capacity to serve the development.

The Concurrency Analysis attached, displays the impact of this development. Capacity is not an issue within the Concurrency Service Area (CSA).

Thank you and if I may be of further assistance, please contact me at 239-335-1432

Sincerely,

Cindy Leal Brizuela, Senior Planner

#### LEE COUNTY SCHOOL DISTRICT'S SCHOOL CONCURRENCY ANALYSIS

**REVIEWING AUTHORITY** Lee County School District

NAME/CASE NUMBER CPA2020-00002

OWNER/AGENT Morris-Depew Associates

ITEM DESCRIPTION various amendments; all impacts in East CSA, sub area E2

**LOCATION** 32-43-26-00-00003.0000 and others

**ACRES** 345.00

CURRENT FLU Sub-outlying Suburban

CURRENT ZONING RPD

PROPOSED DWELLING UNITS BY

TYPE

Single Family	Multi Family	Mobile Home
1035	0	0

	Student Generation Rates								
		Projected							
STUDENT GENERATION	SF	MF	MH	Students					
Elementary School	0.149			154.22					
Middle School	0.071			73.49					
High School	0.077			79.70					

Source: Lee County School District, September 8, 2018 letter

		CSA Projected			Available Capacity	LOS is 100%	Adjacent CSA Available Capacity
CSA SCHOOL NAME 2022/23	CSA Capacity (1)	Enrollment (2)	Capacity	Project	W/Impact	Capacity	w/Impact
East CSA, Elementary	15,099	14,469	630	154	476	97%	
East CSA, Middle	7,535	6,531	1,004	73	931	88%	
East CSA, High	10,362	8,233	2,129	80	2049	80%	

<sup>(1)</sup> Permanent Capacity as defined in the Interlocal Agreement and adopted in the five (5) years of the School District's Five Year Plan

Prepared by: Cindy Leal Brizuela, Senior Planner

<sup>(2)</sup> Projected Enrollment per the five (5) years of the School District's Five Year Plan plus any reserved capacity (development has a valid finding of capacity)

<sup>(3)</sup> Available Adjacent CSA capacity is subject to adjacency criteria as outlined in the Interlocal Agreement and the School District's School Concurrency Manual



## DEPARTMENT OF COMMUNITY DEVELOPMENT

## Memo

To: Sharon Jenkins-Owen, Planner, Principal

From: Lili Wu, Planner, Senior

Date: Sept. 24, 2020

**Subject: Lee County Home Map Amendment (CPA2020-00002)** 

Infrastructure Planning staff has reviewed the reference application which requests to change the current land use designation from "Sub-Outlying Suburban (2 unit/acre)" to "Outlying Suburban (3 unit/acre)" and "Wetlands". The property is located on the east side of Buckingham Road, less than one mile south of SR 80. Access to the property will be provided via an existing driveway on Buckingham Road.

CPA application is required to provide the information of a short range (5 years) and long range (20+ years) level of service (LOS) analysis. The 5 year analysis indicates that Buckingham Road from SR 80 to Orange River Blvd is projected to operate at LOS "F" with and without the project in Year 2025. SR 80 from Buckingham Road to SR 31 is projected to operate at LOS "D" without project and LOS "E" with project which is below the State adopted LOS standard in Year 2025.

The Long Range 2040 Horizon LOS analysis indicates that Buckingham Road from Gunnery Road to SR 80, Orange River Blvd from SR 80 to Buckingham Road, SR 80 from Buckingham Road to SR 31, and SR 31 from SR 80 to SR 78 are projected to operate at LOS "F" with and without the project in Year 2040.

Buckingham Road is an arterial and Orange River Blvd is a collector maintained by County. SR 80 and SR31 are arterials maintained by State.

# TO VIEW APPLICANT MATERIALS, CLICK THE LINK BELOW:

# Click Here